Vocabulary		
Key Word	Definition	
aerial	from the air	
cardinal points	points on a compass	
compass	shows you north, south, east, west	
data	information you gather	
directions	how to get somewhere	
investigation	find out new things	
local	near to me	
observation	look closely	
pictogram	pictures to show how much of something there is	
Route	the way to get from one place to another	
symbols	pictures that show information	
tally	amount of something, counted in fives	

Geography Knowledge Organiser Our Local Park Fieldwork Unit Year 1

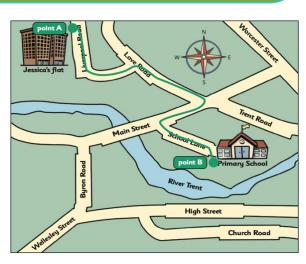


Key Questions

Where is our local park and how do people get there?

How can we collect data about the key features of our local park?

How can we present data about our local park's facilities?

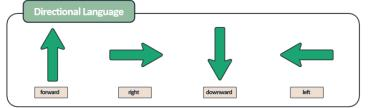


North



West

East



South

Vocabulary

	•
Key Word	Definition
observation	Seeing the environment by looking for ourselves
direction	Information on which way to go.
fieldwork	Scientific research, exploration, or observation that happens outside the classroom
compass	An instrument for showing direction.
Maps	A picture of a particular areas of the earth or sky drawn or printed to scale on a flat surface.
journey	A trip from one place to another.
pictogram	A pictorial sign or symbol that represents a word or idea.

Geography Knowledge Organiser:

Our school grounds (Fieldwork Unit Year 1)

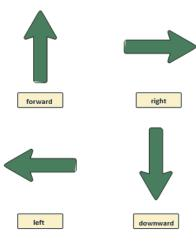



Key Questions

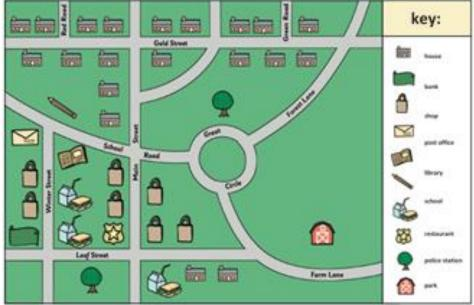
 Which features in our school grounds encourage plant life?

Where on our school grounds could we encourage plant life?

How can we share the locations in our school where we would encourage plant life?







Vocabulary		
Key Word	Definition	
address	a place where you live or a business is located.	
capital	The city where the government is located.	
continent	One of the earth's seven major areas of land.	
city	a large and important town where many people live and work.	
human features	Things made or built by humans.	
physical features	Natural features of the earth.	

Geography Knowledge Organiser:

The World and My School Year 1



Key Questions

What is my classroom like?

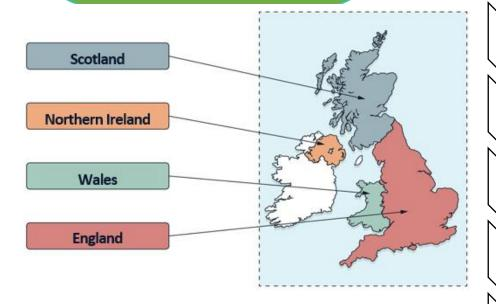
Where is my school on the street

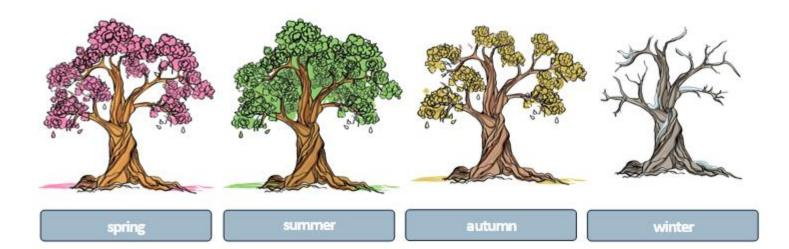
Where is my town in the country?

What are the seasons like in the United Kinadom?

Where is my country in the world?

How is the weather different around the world?









Vocabulary

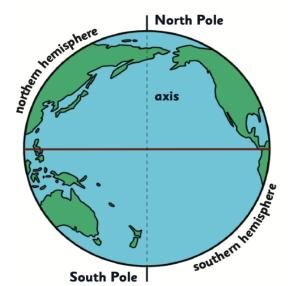
Key Word	Definition
atlas	map of the world
capital	the major city in a country
city	a large town
continent	main parts of land in the world
country	a place with its own rules and culture
equator	imaginary line around the middle of the Earth
landmark	important feature of a place
location	where something is
village	smaller than a town
vegetation	plants found all together in one place
temperate	cooler temperature
town	a built up area

Knowledge Organiser Geography Year 2 My local area and Tromso, Norway

Norway is a country in Europe. The capital city of Norway is Oslo. Tromso is a city in Norway.

Most of Tromso is on an island, and the rest is on the mainland. Tromso has a sub-arctic climate. usually with long, cold winters and short, warm-to-cool summers.





Key Questions

Can I use atlases and globes to discover the continents and oceans of the world?

What is the effect of the equator and the poles on the climate across the world?

What are the countries, capital cities and surrounding seas of the UK?

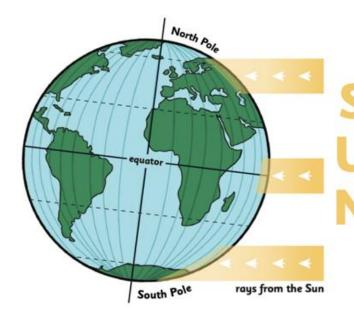
- Where is my local area and what are the key human and physical features?
- Can I create a map of my school using key map features?
- Can I create a map of my local area using aerial photographs?
- Where is Norway?
- How do the physical features of Tromso, Norway compare to my local area?
- How do the human features of Tromso compare to my local area?
- What are the similarities and differences between my local area and Tromso,, Norway?'

Vocabulary

Key Word	Definition
atmosphere	The gases surround the earth
forecast	The state as likely to happen; predict.
mild	Gentle or calm
thermometer	an instrument for measuring and indicating temperature
precipitation	rain, snow, sleet, or hail that falls to or condenses on the ground
symbol	a mark or character to represent a real feature on a map
weathervane	a revolving pointer to show the direction of the wind, typically mounted on top of a building.

Geography Knowledge Organiser:

Weather and Climate (Fieldwork unit – Year 2)



Key Questions

• What is the difference between weather and climate?

How can we read a weather map?

How can we collect weather data?

How can we collect and record weather data?

How can we present weather data?

How can we analyse our weather data and evaluate our fieldwork?

